
Street View Analysis Burwood Rd


14052_134 Burwood Rd_14.08.20


TURNER




Viewpoint locations








Viewpoint A - Proposed








Viewpoint B - Proposed



Viewpoint C - Existing




Viewpoint C - Proposed











Viewpoint D - Proposed

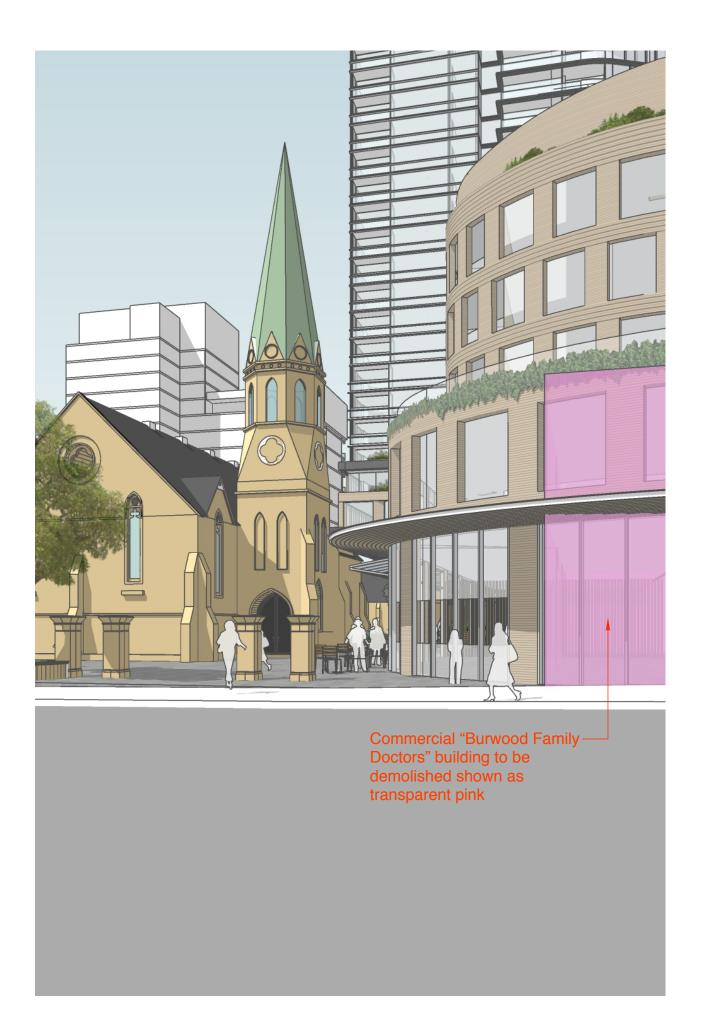















Viewpoint F - Proposed

















Viewpoint H - Proposed






















Viewpoint K - Proposed